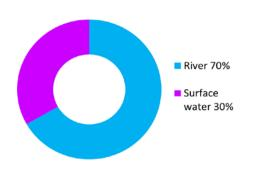
Ayr south (Potentially Vulnerable Area 12/13)

Local Plan District	Local authority	Main catchment
Ayrshire	South Ayrshire Council	River Doon

Summary of flooding impacts



At risk of flooding

- 20 residential properties
- 10 non-residential properties
- £40,000 Annual Average Damages

(damages by flood source shown left)

Summary of objectives to manage flooding

Objectives have been set by SEPA and agreed with flood risk management authorities. These are the aims for managing local flood risk. The objectives have been grouped in three main ways: by reducing risk, avoiding increasing risk or accepting risk by maintaining current levels of management.

Many organisations, such as Scottish Water and energy companies, actively maintain and manage their own assets including their risk from flooding. Where known, these actions are described here. Scottish Natural Heritage and Historic Environment Scotland work with site owners to manage flooding where appropriate at designated environmental and/or cultural heritage sites. These actions are not detailed further in the Flood Risk Management Strategies.

Summary of actions to manage flooding

The actions below have been selected to manage flood risk.

Flood protection scheme/works	Natural flood management works	New flood warning	Community flood action groups	Property level protection scheme	Site protection plans
Flood protection study	Natural flood management study	Maintain flood warning	Awareness raising	Surface water plan/study	Emergency plans/response
Maintain flood protection scheme	Strategic mapping and modelling	Flood forecasting	Self help	Maintenance	Planning policies

Ayr south (Potentially Vulnerable Area 12/13)

Local Plan District	Local authority	Main catchment
Ayrshire	South Ayrshire Council	River Doon

Background

This Potentially Vulnerable Area is located to the south of Ayr (shown below). It is approximately 10km² which includes Newark, Mountcharles, Alloway and Carcluie.



There are approximately 20 residential properties and 10 non-residential properties at risk of flooding. The Annual Average Damages are approximately £40,000.

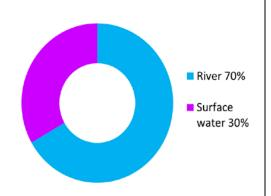


Figure 1: Annual Average Damages by flood source

Summary of flooding impacts

River flooding is primarily from the River Doon which flows in a northerly direction towards Ayr before discharging to the Firth of Clyde. Flooding from the River Doon is predicted to affect residential areas of Mountcharles and Alloway, and agricultural land from Doonholm to Monkwood. The main road link at risk is the A77.

Surface water flooding is likely to occur on agricultural and de-forested areas of land, particularly those low lying areas adjacent to the River Doon. There is potential for interaction with river flooding in this location.

Within this Potentially Vulnerable Area it is estimated that climate change will increase the number of residential properties at risk of flooding from approximately 20 to 30.

The risk of flooding to people and property, as well as to community facilities, utilities, the transport network, designated sites and agricultural land is summarised in Table 1. The damages associated with floods of different likelihood are shown in Figure 2. Residential properties affected by river flooding experience the highest economic impact at approximately 50% of the damages. Non-residential properties also provide a notable portion of the damages.

The location of the impacts of flooding is shown in Figure 3. Most of the impacts are within Alloway, Brae of Auchendrane and Nether Auchendrane. The railway line is at risk of flooding at Carcluie.

	1 in 10	1 in 200	1 in 1000
	High likelihood	Medium likelihood	Low likelihood
Residential properties (total 1,100)	<10	20	30
Non-residential properties (total 70)	<10	10	10
People	<10	40	60
Community facilities	0	<10 Educational buildings	<10 Educational buildings
Utilities assets	0	<10	<10
Transport links - roads (km)	0.3 (of which 0.1 is A road)	0.6 (of which 0.3 is A road)	0.7 (of which 0.3 is A road)
Transport links - rail (km)	0.4	0.4	0.4
Environmental designated areas (km²)	0	0	0
Designated cultural heritage sites	6	7	7
Agricultural land (km²)	0.3	0.4	0.4

Table 1: Summary of flooding impacts¹

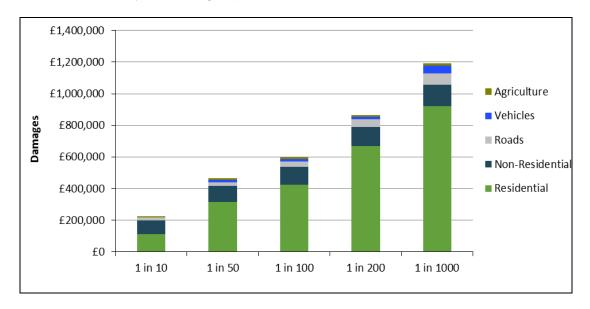


Figure 2: Damages by flood likelihood

History of flooding

The majority of records within the area involve the River Doon where floods have affected the adjacent low lying land. These records start in 1857 with the last record being from October 1977, which described the river as having the highest recorded flows. These flood have had limited impacts to properties.

Some receptors are counted more than once if flooded from multiple sources

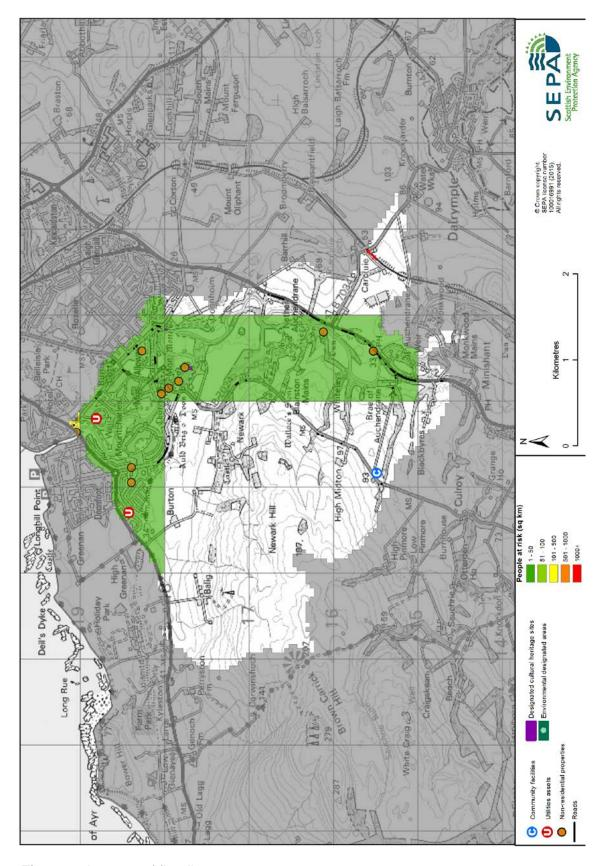


Figure 3: Impacts of flooding

Objectives to manage flooding in Potentially Vulnerable Area 12/13

Objectives provide a common goal and shared ambition for managing floods. These objectives have been set by SEPA and agreed with flood risk management authorities following consultation. They were identified through an assessment of the underlying evidence of the causes and impacts of flooding. Target areas have been set to focus actions; they do not necessarily correspond to areas at risk in SEPA's flood map. The objectives below have been set for Ayr south Potentially Vulnerable Area.

Target area	Objective	ID	Indicators within PVA
Applies across Ayrshire Local Plan District	Avoid an overall increase in flood risk	12039	20 residential properties£40,000 Annual Average Damages
Applies across Ayrshire Local Plan District	Reduce overall flood risk	12082	20 residential properties£40,000 Annual Average Damages
Applies across Ayrshire Local Plan District	Organisations such as Scottish Water, energy companies and Historic Environment Scotland actively maintain and manage their own assets, including the risk of flooding. These actions are not detailed further in the Flood Risk Management Strategies.		

Actions to manage flooding in Potentially Vulnerable Area 12/13

Actions describe where and how flood risk will be managed. These actions have been set by SEPA and agreed with flood risk management authorities following consultation. Selection of actions to deliver the agreed objectives was based on a detailed assessment and comparison of economic, social and environmental criteria. The actions shaded and then described below have been selected as the most appropriate for Ayr south Potentially Vulnerable Area.

Selected acti	ons				
Flood protection scheme/works	Natural flood management works	New flood warning	Community flood action groups	Property level protection scheme	Site protection plans
Flood protection study	Natural flood management study	Maintain flood warning	Awareness raising	Surface water plan/study	Emergency plans/response
Maintain flood protection scheme	Strategic mapping and modelling	Flood forecasting	Self help	Maintenance	Planning policies

Action (ID):	STRATEGIC MAPPING AND MODELLING (120820019)			
Objective (ID):	Reduce overall flood risk (12082)			
Delivery lead:	Scottish Water			
Status:	Not started Indicative delivery: 2016-2021			
Description:	Scottish Water will review the assessment of flood risk within the highest risk sewer catchments to improve knowledge and understanding of surface water flood risk.			

Action (ID):	FLOOD FORECASTING	(120820009)	
Objective (ID):	Reduce overall flood risk	(12082)	
Delivery lead:	SEPA		
Status:	Existing	Indicative delivery:	Ongoing
Description:	The Scottish Flood Forec SEPA and the Met Office statements which are issuservice also provides infowarnings, giving people a flooding on their home or SEPA's website.	that produces daily ued to Category 1 armation which allow better chance of re	national flood guidance nd 2 Responders. The s SEPA to issue flood ducing the impact of

Action (ID):	SELF HELP (120820011)		
Objective (ID):	Reduce overall flood risk (12082)			
Delivery lead:				
Status:	Existing	Indicative delivery:	Ongoing	
Description:	Everyone is responsible for protecting themselves and their property from flooding. Property and business owners can take simple steps to reduce damage and disruption to their homes and businesses should flooding happen. This includes preparing a flood plan and flood kit, installing property level protection, signing up to Floodline and Resilient Communities initiatives, and ensuring that properties and businesses are insured against flood damage.			

Action (ID):	AWARENESS RAISING	(120820013)	
Objective (ID):	Reduce overall flood risk	(12082)	
Delivery lead:	Responsible authorities		
Status:	Existing	Indicative delivery:	Ongoing
Description:	SEPA and the responsible awareness of flood risk. It actions that prepare individual can reduce the overall important from 2016 SEPA will engal participation in national in Neighbourhood Watch School authorities and combod Local authorities will be unactivities. Further details	mproved awareness iduals, homes and be pact. gage with the commitiatives, including peotland. In addition, munity resilience grandertaking additional	unity through local artnership working with SEPA will engage with oups where possible.

Action (ID):	MAINTENANCE (120820007)			
Objective (ID):	Reduce overall flood risk (12082)			
Delivery lead:	South Ayrshire Council, asset / land managers			
Status:	Existing Indicative delivery: Ongoing			
Description:	Local authorities have a duty to assess watercourses and carry out clearance and repair works where such works would substantially reduce flood risk. They produce schedules of clearance and repair works and make these available for public inspection. Scottish Water undertake inspection and repair on the public sewer network. Asset owners and riparian landowners are responsible for the maintenance and management of their own assets including those which help to reduce flood risk.			

Action (ID):	EMERGENCY PLANS/RESPONSE (120820014)			
Objective (ID):	Reduce overall flood risk (12082)			
Delivery lead:	Category 1 and 2 Responders			
Status:	Existing	Indicative delivery:	Ongoing	
Description:	Providing an emergency response to flooding is the responsibility of many organisations, including local authorities, the emergency services and SEPA. Effective management of an emergency response relies on emergency plans that are prepared under the Civil Contingencies Act 2004 by Category 1 and 2 Responders. The emergency response by these organisations is co-ordinated through regional and local resilience partnerships. This response may be supported by the work of voluntary organisations.			

Action (ID):	PLANNING POLICIES (120390001)		
Objective (ID):	Avoid an overall increase in flood risk (12039)		
	Reduce overall flood risk (12082)		
Delivery lead:	Planning authority		
Status:	Existing	Indicative delivery:	Ongoing
Description:	Scottish Planning Policy and accompanying Planning Advice Notes set out Scottish Ministers' priorities for the operation of the planning system and for the development and use of land. In terms of flood risk management, the policy supports a catchment-scale approach to sustainable flood risk management and aims to build the resilience of our cities and towns, encourage sustainable land management in our rural areas, and to address the long-term vulnerability of parts of our coasts and islands. Under this approach, new development in areas with medium to high likelihood of flooding should be avoided. For further information on the application of national planning policies see Annex 2.		