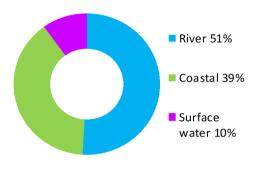
Poolewe (Potentially Vulnerable Area 01/12)

Local Plan District	Local authority	Main catchment
Highland and Argyll	The Highland Council	River Ewe

Summary of flooding impacts



At risk of flooding

- <10 residential properties
- <10 non-residential properties
- £28,000 Annual Average Damages

(damages by flood source shown left)

Summary of objectives to manage flooding

Objectives have been set by SEPA and agreed with flood risk management authorities. These are the aims for managing local flood risk. The objectives have been grouped in three main ways: by reducing risk, avoiding increasing risk or accepting risk by maintaining current levels of management.

Many organisations, such as Scottish Water and energy companies, actively maintain and manage their own assets including their risk from flooding. Where known, these actions are described here. Scottish Natural Heritage and Historic Environment Scotland work with site owners to manage flooding where appropriate at designated environmental and/or cultural heritage sites. These actions are not detailed further in the Flood Risk Management Strategies.

Summary of actions to manage flooding

The actions below have been selected to manage flood risk.

Flood protection scheme/works	Natural flood management works	New flood warning	Community flood action groups	Property level protection scheme	Site protection plans
Flood protection study	Natural flood management study	Maintain flood warning	Awareness raising	Surface water plan/study	Emergency plans/response
Maintain flood protection scheme	Strategic mapping and modelling	Flood forecasting	Self help	Maintenance	Planning policies

Poolewe (Potentially Vulnerable Area 01/12)

Local Plan District	Local authority	Main catchment
Highland and Argyll	The Highland Council	River Ewe

Background

This Potentially Vulnerable Area is approximately 125km². It is located around Loch Maree (shown below). It is a mainly rural area but includes the communities of Poolewe and Talladale.

The A832 passes through the area.



© Crown copyright. SEPA licence number 100016991 (2015). All rights reserved.

Loch Maree is the main water body in the Potentially Vulnerable Area. There are several small rivers draining into the loch and the River Ewe which connects Loch Maree to the coast at Loch Ewe.

There are fewer than 10 residential and non-residential properties at risk of flooding.

The Annual Average Damages are approximately £28,000 with the majority caused by river flooding.

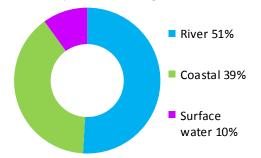


Figure 1: Annual Average Damages by flood source

132

Summary of flooding impacts

The A832 is subject to river flooding near Talladale and in Poolewe. The road is also at risk of coastal flooding just to the north of Poolewe. A few isolated properties are at risk of river flooding from small watercourses, particularly where their flow may be restricted by culverts and bridges.

The risk of flooding to people and property, as well as to community facilities, utilities, the transport network, designated sites and agricultural land is summarised in Table 1.

Roads potentially affected by flooding include the A832. Four designated cultural heritage sites and extensive areas of environmental importance are at risk within this area. The sites affected include Special Areas of Conservation, Special Protection Areas, and Sites of Special Scientific Interest at Beinn Eighe, Talladale Gorge, Loch Maree Islands, and Ardlair / Letterewe.

The damages associated with floods of different likelihood are shown in Figure 2. For this Potentially Vulnerable Area the highest damages are to residential properties followed by damages to roads.

The location of the impacts of flooding is shown in Figure 3.

	1 in 10 High likelihood	1 in 200 Medium likelihood	1 in 1000 Low likelihood
Residential properties (total 60)	<10	<10	<10
Non-residential properties (total 40)	<10	<10	<10
People	<10	10	10
Community facilities	0	0	0
Utilities assets	0	0	0
Transport links (excluding minor roads)	Roads at 20 locations	Roads at 20 locations	Roads at 20 locations
Environmental designated areas (km²)	88	88	89
Designated cultural heritage sites	4	4	4
Agricultural land (km²)	0.8	1	2

Table 1: Summary of flooding impacts¹

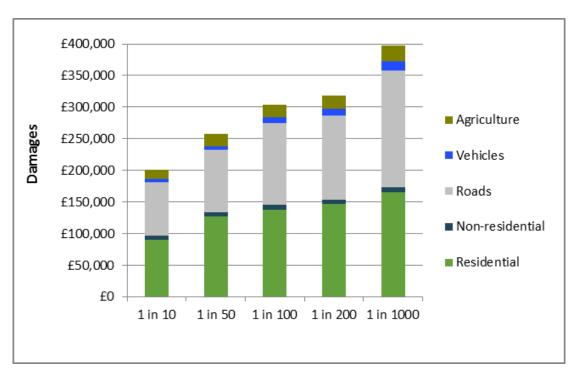


Figure 2: Damages by flood likelihood

History of flooding

There is no record of large floods in this Potentially Vulnerable Area.

-

133

Some receptors are counted more than once if flooded from multiple sources

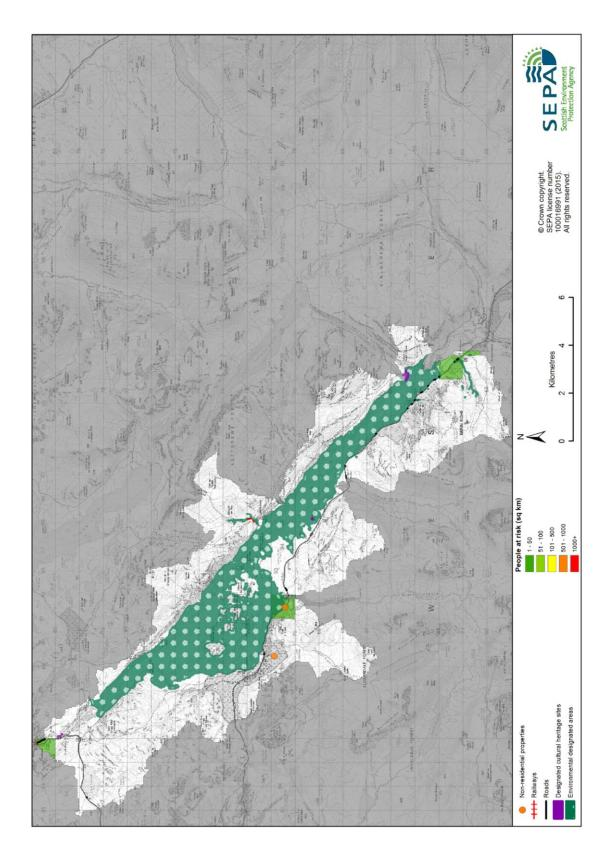


Figure 3: Impacts of flooding

Objectives to manage flooding in Potentially Vulnerable Area 01/12

Objectives provide a common goal and shared ambition for managing floods. These objectives have been set by SEPA and agreed with flood risk management authorities following consultation. They were identified through an assessment of the underlying evidence of the causes and impacts of flooding. Target areas have been set to focus actions; they do not necessarily correspond to areas at risk in SEPA's flood map. The objectives below have been set for Poolewe Potentially Vulnerable Area.

Target area	Objective	ID	Indicators within PVA
Applies across Highland and Argyll Local Plan District	Avoid an overall increase in flood risk	100001	<10 residential properties£28,000 Annual Average Damages
Applies across Highland and Argyll Local Plan District	Reduce overall flood risk	100002	<10 residential properties£28,000 Annual Average Damages
Applies across Highland and Argyll Local Plan District	Organisations such as Scottish Water, energy companies and Historic Environment Scotland actively maintain and manage their own assets, including the risk of flooding. These actions are not detailed further in the Flood Risk Management Strategies.		

Actions to manage flooding in Potentially Vulnerable Area 01/12

Actions describe where and how flood risk will be managed. These actions have been set by SEPA and agreed with flood risk management authorities following consultation. Selection of actions to deliver the agreed objectives was based on a detailed assessment and comparison of economic, social and environmental criteria. The actions shaded and then described below have been selected as the most appropriate for Poolewe Potentially Vulnerable Area.

Selected acti	ons				
Flood protection scheme/works	Natural flood management works	New flood warning	Community flood action groups	Property level protection scheme	Site protection plans
Flood protection study	Natural flood management study	Maintain flood warning	Awareness raising	Surface water plan/study	Emergency plans/response
Maintain flood protection scheme	Strategic mapping and modelling	Flood forecasting	Self help	Maintenance	Planning policies

Action (ID):	FLOOD FORECASTING	(1000020009)	
Objective (ID):	Reduce overall flood risk	(100002)	
Delivery lead:	SEPA		i
Status:	Existing	Indicative delivery:	Ongoing
Description:	The Scottish Flood Fored SEPA and the Met Office statements which are issuservice also provides infowarnings, giving people a flooding on their home or SEPA's website. The Potentially Vulnerablarea.	that produces daily ued to Category 1 a rmation which allow better chance of rebusiness. For more	, national flood guidance nd 2 Responders. The vs SEPA to issue flood educing the impact of e information please visit

Action (ID):	SELF HELP (100002001	11)	
Objective (ID):	Reduce overall flood risk (100002)		
Delivery lead:	_		
Status:	Existing	Indicative delivery:	Ongoing
Description:	Everyone is responsible for protecting themselves and their property from flooding. Property and business owners can take simple steps to reduce damage and disruption to their homes and businesses should flooding happen. This includes preparing a flood plan and flood kit, installing property level protection, signing up to Floodline and Resilient Communities initiatives, and ensuring that properties and businesses are insured against flood damage.		

Action (ID):	AWARENESS RAISING	(1000020013)	
Objective (ID):	Reduce overall flood risk	(100002)	
Delivery lead:	Responsible authorities		
Status:	Existing	Indicative delivery:	Ongoing
Description:	SEPA and the responsible awareness of flood risk. It actions that prepare individual can reduce the overall important from 2016 SEPA will engal participation in national in Neighbourhood Watch School authorities and combodities and combodities. Further details to activities. Further details	mproved awareness iduals, homes and be pact. gage with the commitiatives, including peotland. In addition, munity resilience grandertaking additional	s of flood risk and pusinesses for flooding unity through local artnership working with SEPA will engage with pups where possible.

Action (ID):	MAINTENANCE (1000020007)			
Objective (ID):	Reduce overall flood risk (100002)			
Delivery lead:	The Highland Council, asset / land managers			
Status:	Existing	Indicative delivery:	Ongoing	
Description:	Local authorities have a duty to assess watercourses and carry out clearance and repair works where such works would substantially reduce flood risk. They produce schedules of clearance and repair works and make these available for public inspection. Scottish Water undertake inspection and repair on the public sewer network. Asset owners and riparian landowners are responsible for the maintenance and management of their own assets including those which help to reduce flood risk.			

Action (ID):	EMERGENCY PLANS/R	ESPONSE (100002	20014)	
Objective (ID):	Reduce overall flood risk (100002)			
Delivery lead:	Category 1 and 2 Responders			
Status:	Existing	Indicative delivery:	Ongoing	
Description:	Providing an emergency response to flooding is the responsibility of many organisations, including local authorities, the emergency services and SEPA. Effective management of an emergency response relies on emergency plans that are prepared under the Civil Contingencies Act 2004 by Category 1 and 2 Responders. The emergency response by these organisations is co-ordinated through regional and local resilience partnerships. This response may be supported by the work of voluntary organisations.			

Action (ID):	PLANNING POLICIES (1000010001)			
Objective (ID):	Avoid an overall increase	in flood risk (10000	01)	
	Reduce overall flood risk	(100002)		
Delivery lead:	Planning authority			
Status:	Existing	Indicative delivery:	Ongoing	
Description:	Scottish Planning Policy a set out Scottish Ministers system and for the develorisk management, the policy sustainable flood risk management our cities and towns, encoural areas, and to address coasts and islands. Unde with medium to high likelifurther information on the Annex 2.	' priorities for the op opment and use of la licy supports a catch nagement and aims ourage sustainable l ss the long-term vullar this approach, new hood of flooding sho	peration of the planning and. In terms of flood ament-scale approach to to build the resilience of land management in our nerability of parts of our of development in areas build be avoided. For	